

CHICAGO CORINTHIAN YACHT CLUB



SAILING INSTRUCTIONS - AMENDMENT #1

-- Spring Opener Long Distance —

5/27 & 5/28, 2023

9. COURSE

9.1. A course will be chosen by the Race Committee from the following list. The chosen course's letter designation ID shall be displayed on a white mark up board by the Race Committee no later than 10 minutes prior to the first warning signal. The Race Committee may also fly a pennant with the course's letter designation. The Race Committee will make courtesy broadcasts announcing the choice of course on channel 78 VHF. Failure to receive these communications shall not be grounds for redress. This changes RRS 62.1.. There are 12 possible courses. The denotation "P" or "S" after the name of the mark indicates the side on which the mark shall be passed. Otherwise, marks are to be left on the side noted after the course distance.

9.2. COURSES

ID	MARKS OF THE COURSE	DISTANCE
N:	SA 'C' > T > SE2 > 4 Mile Crib > NW "P" > FIN "P"	(19.11 NM, STARBOARD)
N-:	SA 'C' > T > E2 > NW "P" > FIN "P"	(10.41 NM, STARBOARD)
NE:	SA 'C' > E2 > SE2 > R-4 Clemson Shoal > NW "P" > FIN "P"	(22.44 NM, STARBOARD)
NE-:	SA 'C' > $E2 > T > V > NW$ "S" > FIN	(9.98 NM, PORT)
E:	SA 'C' > SE2 > R-4 Clemson Shoal > 4 Mile Crib "P" > NW "P"FIN "P"	(20.81 NM, STARBOARD)
E-:	SA 'C' > SE2 > Dever Crib > NW "P" > FIN "P"	(8.67 NM, STARBOARD)
SE:	SA 'C' > SE2 ''S'' > Dever Crib > 4 Mile Crib > T > NW > FIN	(18.90 NM, PORT)
SE-:	SA C' > SE2 > E2 > NW > FIN	(8.18 NM, PORT)
S:	SA 'C' > Dever Crib > 4 Mile Crib > SE2 > T > V > NW "S" > FIN	(18.15 NM, PORT)
SW-:	SA 'C' > Dever Crib > SE2 > E2 > NW > FIN	(9.96 NM, PORT)
W:	SA 'C' > S > V > T > SE2 > Dever Crib > NW "P" > FIN "P"	(19.36 NM, STARBOARD)
NW	SA 'C' > V > T > SE2 > Dever Crib > NW "P" > FIN "P"	(18.36 NM, STARBOARD)







SAILING INSTRUCTIONS - AMENDMENT #1

-- Spring Opener Long Distance —

5/27 & 5/28, 2023

9.3. CCYC MAINTAINED & DROP MARKS

NOTE: LAT / LONG	in DEGREES &	DECIMAL MINU	TES	
CCYC MARKS	Color	Approximate Latitude/Longitude		Description
SA 'C'	Orange	N41.56.50	W087.34.00	CCYC DROP MARK
CP (SA 'A')	White	N41.57.74	W087.36.40	CCYC circle center
N	White	N41.58.49	W087.36.40	CCYC circle north mark
NE	White	N41.58.27	W087.35.69	CCYC circle northeast mark
Е	White	N41.57.74	W087.35.40	CCYC circle east mark
SE	White	N41.57.21	W087.35.69	CCYC circle southeast mark
S	White	N41.56.99	W087.36.40	CCYC circle south mark
SW	White	N41.57.21	W087.37.11	CCYC circle southwest mark
W	White	N41.57.74	W087.37.40	CCYC circle west mark
NW	White	N41.58.27	W087.37.11	CCYC circle northwest mark
V	White	N42.00.74	W087.36.40	CCYC distant north mark
Т	White	N42.00.12	W087.33.07	CCYC distant northeast mark
E2	White	N41.57.74	W087.32.40	CCYC distant east mark
SE2	White	N41.55.83	W087.31.63	CCYC distant southeast mark
FIN	Tetrahedron	N41.57.68	W087.37.74	CCYC DROP MARK

9.4. GOVERNMENT MARKS UTILIZED

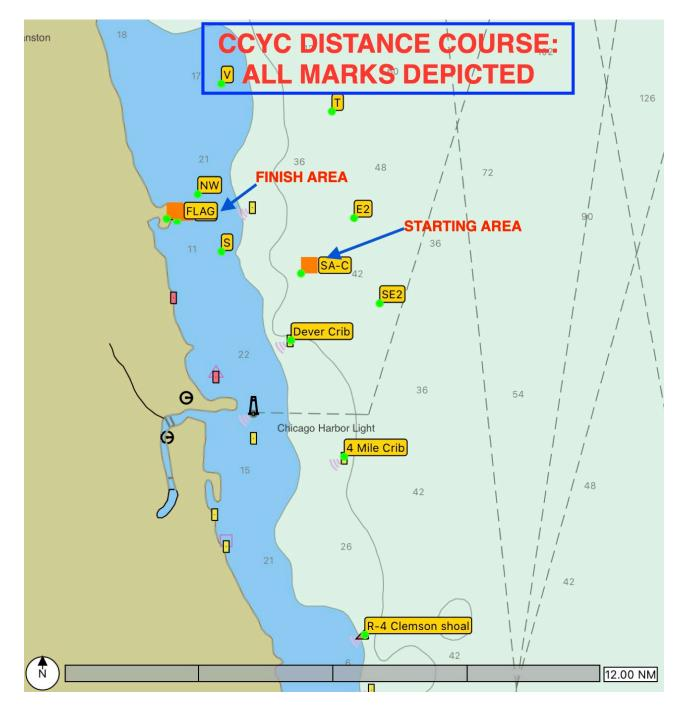
NOTE: LAT / LONG in DEGREES			
USCG Marks	Approximate Latitude/Longitude		USCG Light List #
Dever Crib	N41-55-00	W087-34-18	20040
4 Mile Crib	N41-52-24	W087-32-42	19925
Clemson Shoals 'R-4' #4	N41-48-24.593	W087-32-04.756	19910

SEE FOLLOWING PAGES FOR COURSE DIAGRAMS.





• ALL MARKS DEPICTED

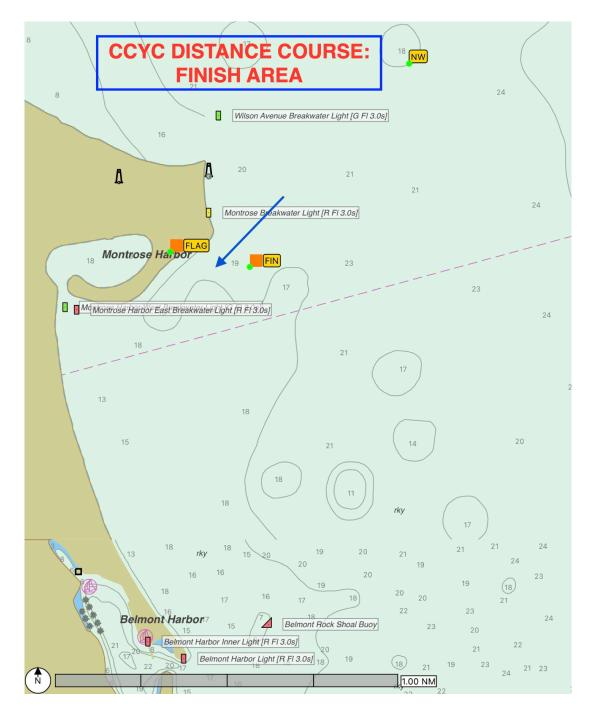






5/27 & 5/28, 2023

• FINISH MARK DETAILS

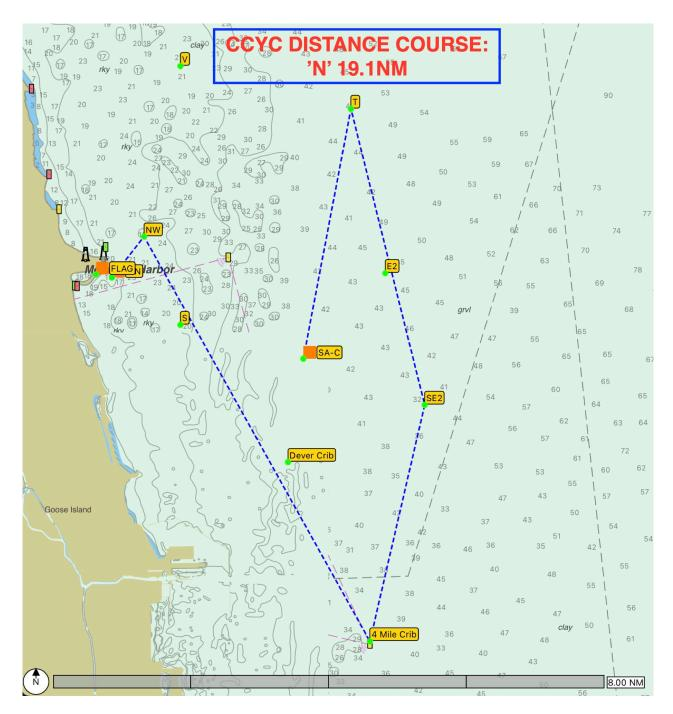






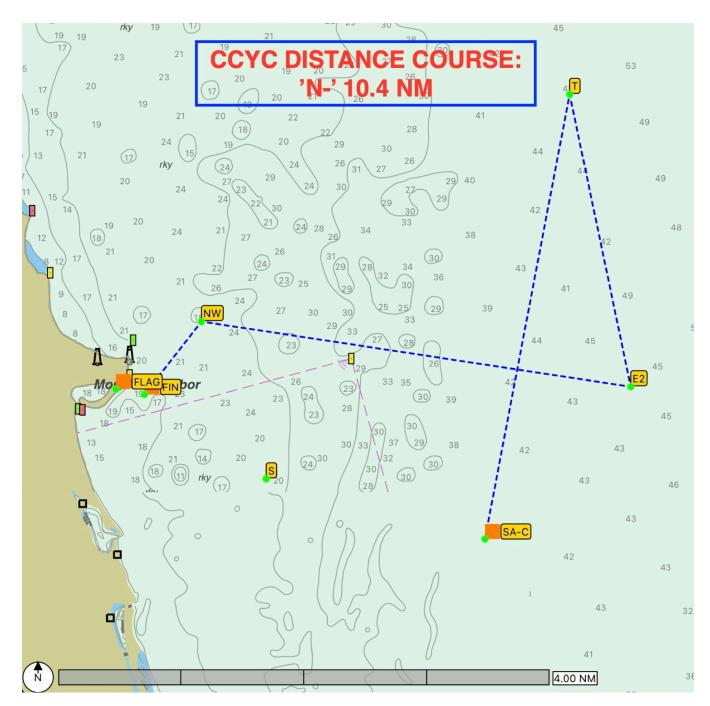
5/27 & 5/28, 2023

COURSE "N"





COURSE "N-"

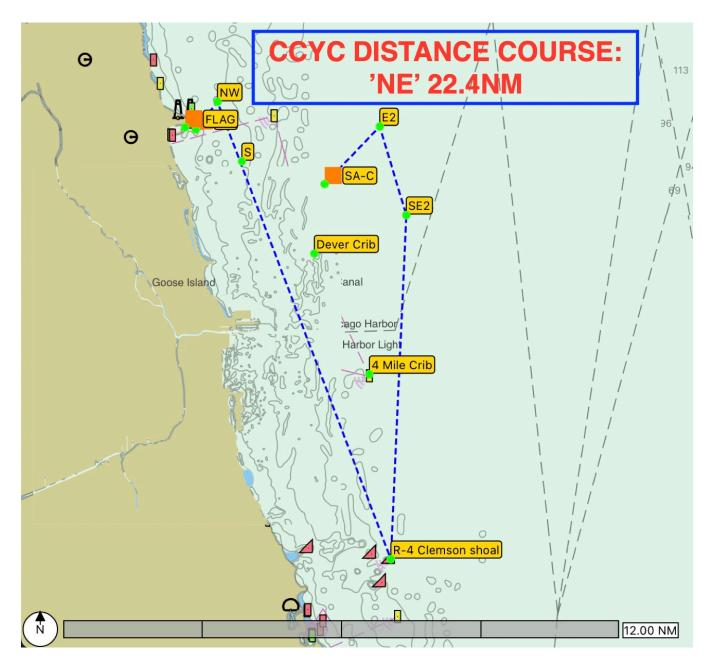






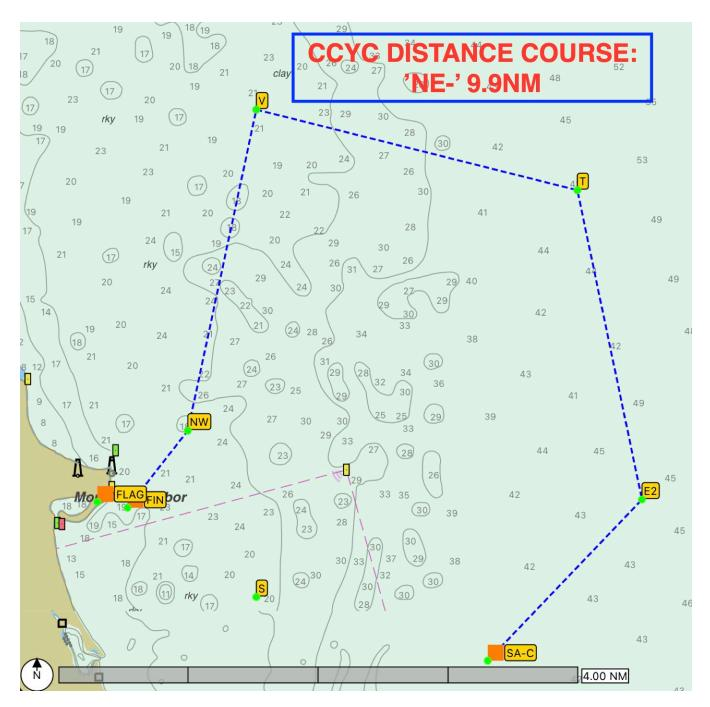
5/27 & 5/28, 2023

COURSE "NE"





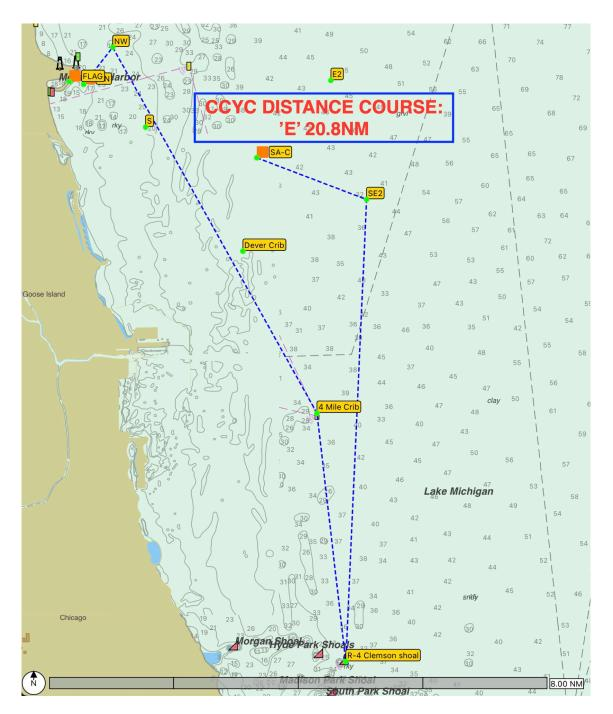
COURSE "NE-"





5/27 & 5/28, 2023

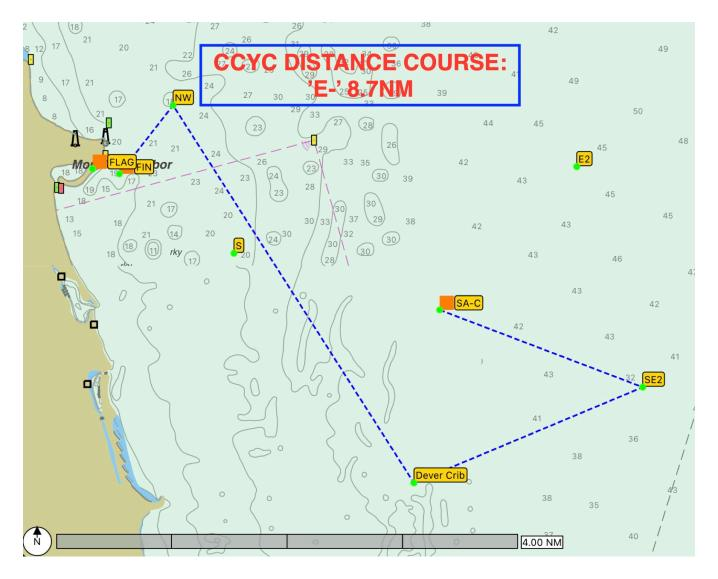
COURSE "E"







COURSE "E-"

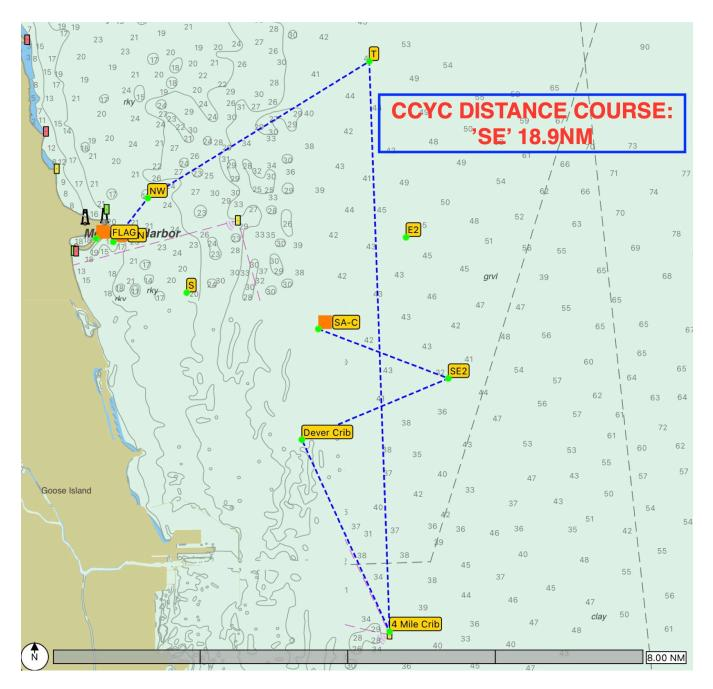






5/27 & 5/28, 2023

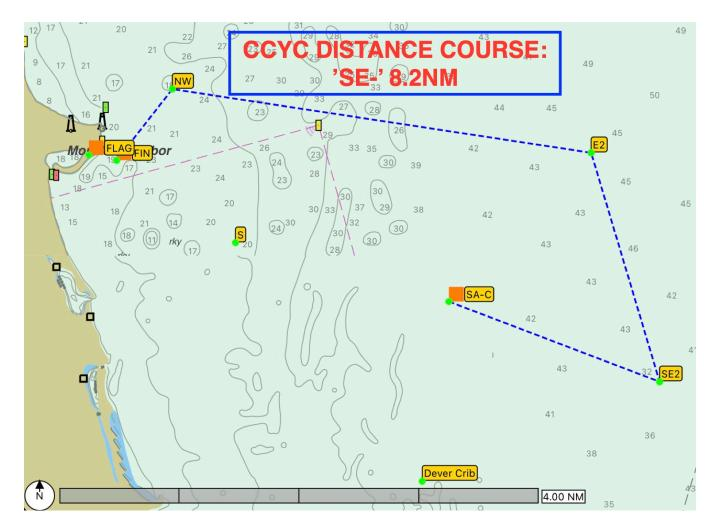
COURSE "SE"



Page 11 of 16



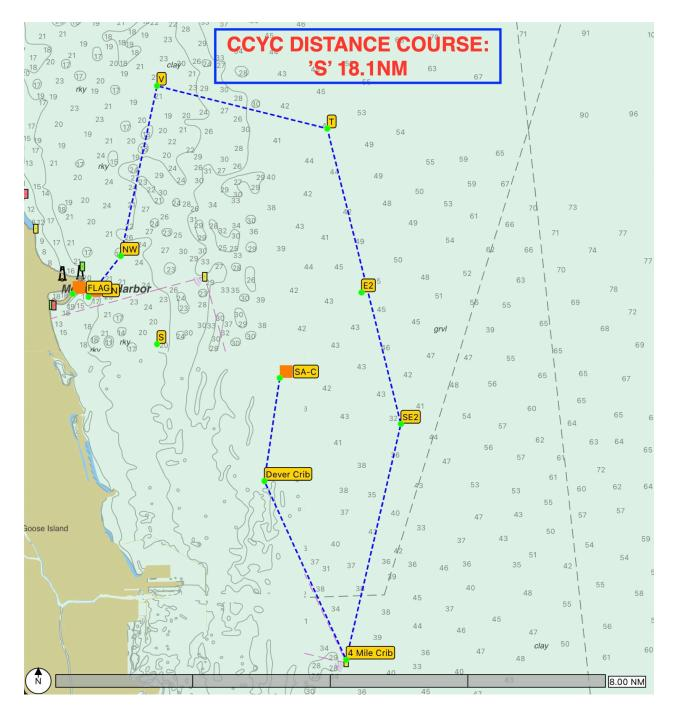
COURSE "SE-"







COURSE "S"

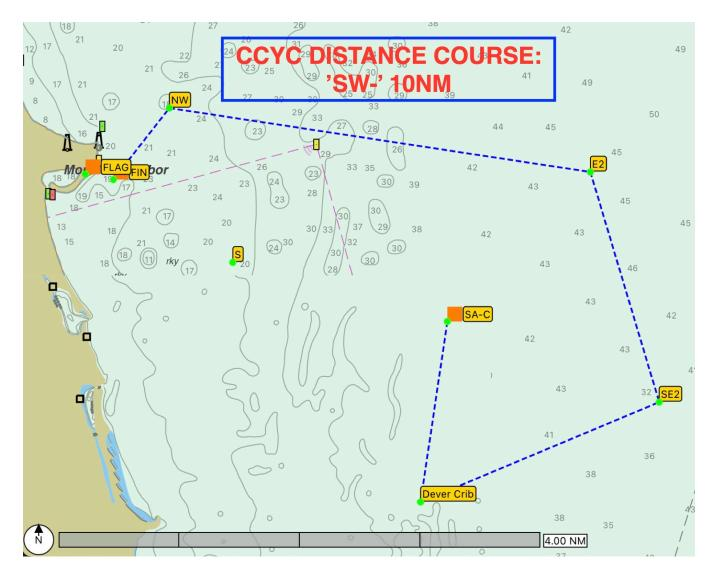






5/27 & 5/28, 2023

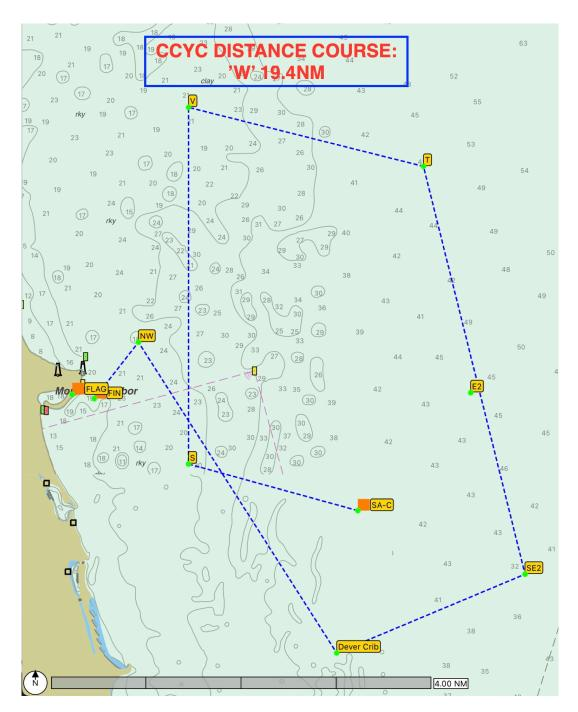
COURSE "SW-"







COURSE "W"







5/27 & 5/28, 2023

COURSE "NW"

